JOHN WAIHEE GOVERNOR



ESTHER UEDA EXECUTIVE OFFICER

STATE OF HAWAII DEPARTMENT OF BUSINESS, ECONOMIC DEVELOPMENT & TOURISM LAND USE COMMISSION Room 104, Old Federal Building 335 Merchant Street Honolulu, Hawaii 96813 Telephone: 587-3822

February 6, 1992

d

Mr. Russell Figueiroa, V. P. R. M. Towill Corporation 73-5574 Maiau Street, Apt. #11 Kailua-Kona, Hawaii 96740-2618

Dear Mr. Figueiroa:

1

Subject: BOUNDARY INTERPRETATION No. 92-01 for T.M.K. No: 5-5-02: 23 for Hawi, North Kohala, Hawaii

Pursuant to your January 9, 1992 letter, please be advised that the subject area is within the Agricultural/Urban Districts.

Blueline prints of your maps with the State Land Use Agricultural/Urban District boundaries designated are enclosed for your reference.

If you have any questions, please call Fred Talon or Bert Saruwatari of my staff at 587-3822.

Sincerely,

latere land

ESTHER UEDA Executive Officer

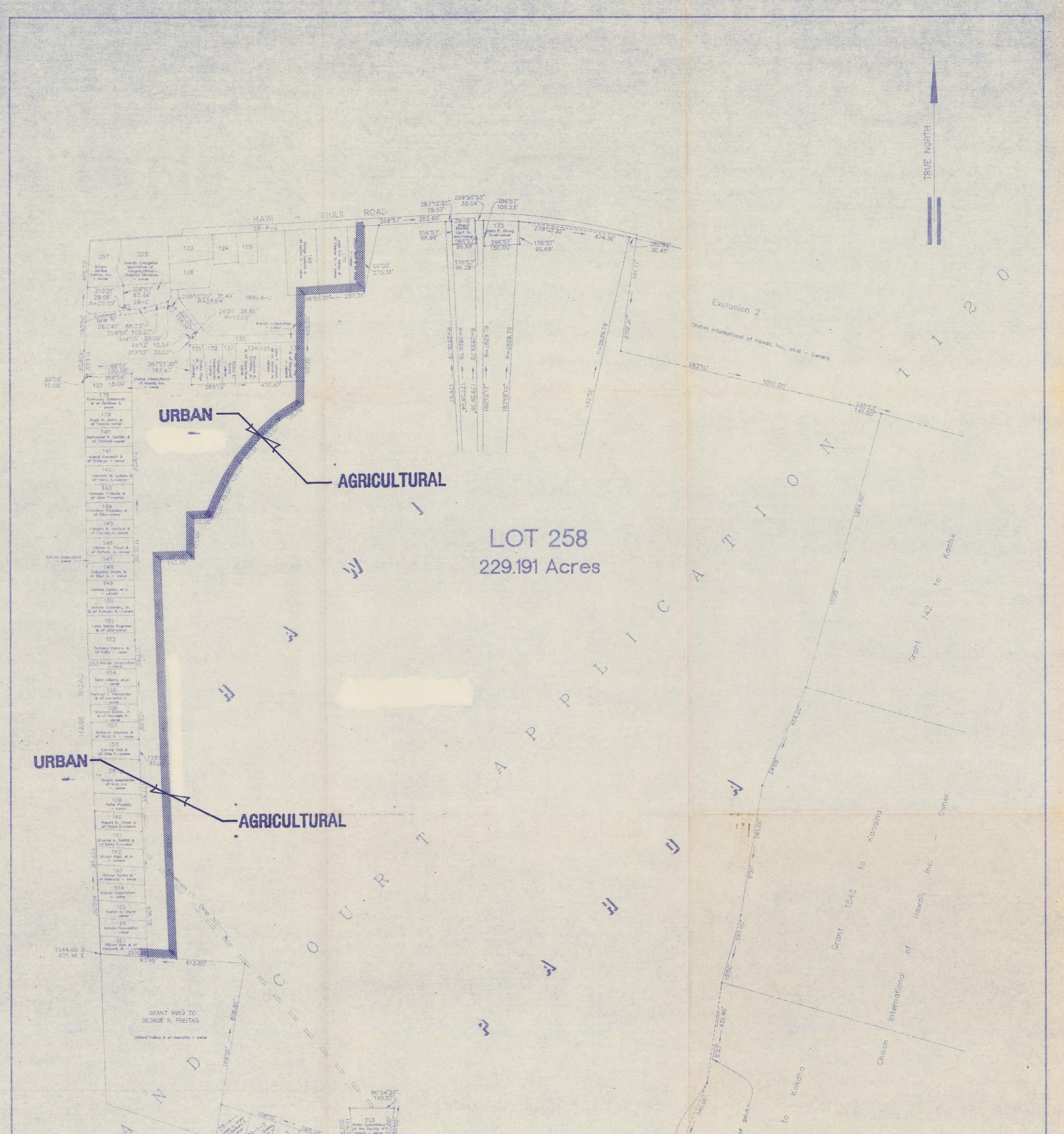
EU:fl

encl: Boundary Interpretation Maps dated February 6, 1992.


cc: Norman Hayashi, Hawaii Planning Director ×Glenn Y. Sato, Tax Maps & Records Supervisor, C&C of Honolulu, Department of Finance

湖

P. W. Pass.



The boundary as located, named and delinested is hereby certified as the notual Land Use District Boundary adopted by the State Land Line Commission, Honolulu, Henrall,



RECEIVED JAN 1 3 1992 State of Hawaii LAND USE COMMISSION

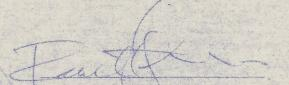
Boundary Interpretation No. 92 01

> This work was prepared by me or under my supervision

R. M. TOWILL CORPORATION .

KAILUA-KONA, HAWAH 96740

4



RUSSELL FIGUEIROA Registered Professional Surveyor Certificate Number 4729 Land Court No. 190

73-5574 MAIAU STREET, #118



Tax Mon Key: 5-5-02: 23 (3rd Division)

1.39 mm

Station "Puu O Nole" A.

Coordinates and Azimuths are referred to Government Survey Triangulation

> 200 (MAR NOW)

> > ×

200'

Note:

5

R. M. TOWILL CORPORATION Engineers - Surveyors - Planners - Photogrammetrists

LAND USE DISTRICT

BOUNDARY INTERPRETATION

LAND COURT APPLICATION 1120

ISLAND OF HAWAII, HAWAII

LOT 258 (MAP 42) OF

AT HAWI, PAHOA, NORTH KOHALA,

62.00'

288'05' 12.95

December 17, 1991.